

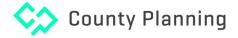


# COMMUNITY ENGAGEMENT #2 SUMMARY REPORT

Published October 5, 2021



# **ACKNOWLEDGMENTS**



#### **CUYAHOGA COUNTY PLANNING COMMISSION**

2079 East 9<sup>th</sup> Street Suite 5-300 Cleveland, OH 44115 216.443.3700 www.CountyPlanning.us www.facebook.com/CountyPlanning www.twitter.com/CountyPlanning

#### **PLANNING TEAM**

Mary Cierebiej, AICP, Executive Director Kevin Leeson, Planner Dan Meaney, GISP, Manager, Information and Research Rachel Novak, AICP, Senior Planner, Project Lead Bryson Odum, Planning Intern James Sonnhalter, Planning Manager, Design & Implementation Micah Stryker, AICP, Senior Planner, Project Lead Sarah Tengen, Planning Intern Robin Watkins, Geographic Information Specialist Blake Woodruff, Planning Intern

#### **COUNTY PLANNING**

Our mission is to inform and provide services in support of the short and long term comprehensive planning, quality of life, environment, and economic development of Cuyahoga County and its cities, villages and townships.





#### **CITY OF MIDDLEBURG HEIGHTS**

Matthew J. Castelli, *Mayor* 15700 Bagley Road Middleburg Heights, Ohio 440.234.8811 www.middleburgheights.com

### **PROJECT TEAM**

Matthew J. Castelli, Mayor Charles Bichara, Director of Economic Development Robert Downey, Mayor Executive Assistant Briant Galgas, Fire Chief James Herron, Service Director Norm Herwerden, Building Commissioner Santo Incorvaia, Law Director Bill Meany, Council Member
Jeff Minch, Recreation Director
Myra Staresina Severyn, Prosecutor/Assistant Law Director
Jason Stewart, Finance Director
Judi Stupka, Administrative Assistant to Mayor Castelli
Ed Tomba, Police Chief

#### 2020 CITY OF MIDDLEBURG HEIGHTS COUNCIL MEMBERS

David Bortolotto, *Council President*Mary Ann Meola, *Council Clerk*Tim Ali, *Council Member*Michael Ference, *Council Member*John Grech, *Council Member* 

Matthew G. McGregor, *Council Member* Bill Meany, *Council Member* Dan Sage, *Council Member* 

# INTRODUCTION

#### **COMMUNITY ENGAGEMENT #2**

Due to COVID-19 and limitations on meeting in person, this Community Engagement exercise was conducted online. The purpose of this second Community Engagement was to introduce the recommended goals and actions, outline what has been accomplished thus far, and solicit input. The exercise was open from July 19<sup>th</sup> through August 23<sup>rd</sup>, 2021 and consisted of an online review of the draft Recommendations document, which was supplemented by an in-depth online survey.

#### **COMMON THEMES & COMMENTS**

Respondents' individual comments were categorized by the theme of the comment. The number of comments in each theme was summed to understand common trends among the responses.

#### **NUMBER OF RESPONDENTS & COMMENTS**

The online survey was open for approximately one month and was completed by 358 respondents, which included 1,469 individual written comments as responses to questions.

#### **NEXT STEPS**

This document and the comments provided by respondents were used to refine the Master Plan's various recommendations. The most common topics helped inform the analysis, priorities, and recommendations of the City's Master Plan.





#### MIDDLEBURG HEIGHTS MASTER PLAN

Welcome to the Second Community Engagement Survey!

#### What is a Master Plan?

A Master Plan outlines a community's vision for the future and then describes specific action steps community leaders can undertake to accomplish that vision. It covers topics such as transportation, housing, economic development, parks and recreation, and business district development.

#### Why do we need your involvement?

This is your community's plan. We need your help and input to ensure the plan reflects what you want to see in Middleburg Heights. The plan will prepare the City, residents, and businesses for the future, and shape future development to match the community's needs and priorities.

Source: County Planning, Online Survey Sample Page

### **TOP 10 THEMES**

Obtaining feedback from residents, stakeholders, and other community members is critical to the success of the Middleburg Heights Master Plan. Feedback from the community is what will ultimately help shape policies and form recommendations, and only with this community input will the Plan be a successful guide for the City.

While this Results Report provides a snapshot of much of the input received, the following ten items were the most common among comments left by residents:

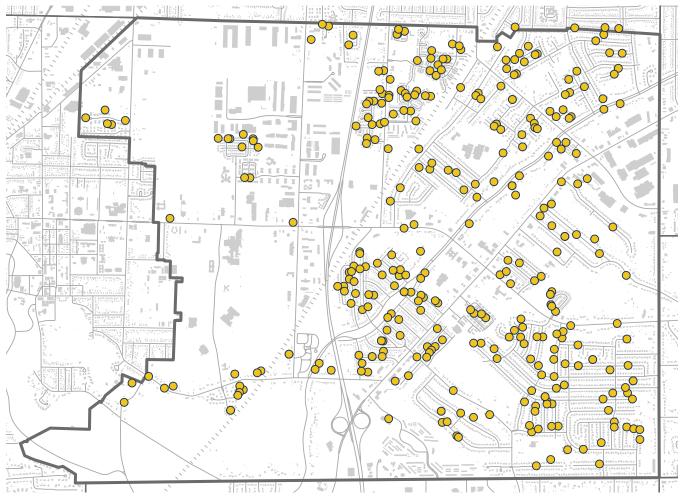
- Overall, respondents are very much in favor of all the various Citywide and Community Focus Area recommendations discussed as part of the Master Plan.
- The redevelopment of Southland, preservation of greenspace and trees, and safe multi-modal opportunities were among the most mentioned ideas respondents would like to see implemented.
- Respondents expressed a strong desire to be able to walk, dine, shop, and explore entertainment options in an outdoor setting as part of future development.
- Respondents would like to see stronger development review processes that integrate cohesive designs, increased landscaping/greenspace and trees, and better/innovative stormwater management.
- Respondents would like to see the Middleburg Heights brand throughout the community and encourage unique, high-quality development that creates desirable destinations.
- In general, respondents are in favor of recreation options that are accessible year round, and want to ensure these amenities have something for all ages, abilities, and preferences.
- Respondents are largely in favor of new bike and pedestrian facilities with enhanced safety features, and want to ensure these improvements will not increase or negatively impact traffic flow.
- Respondents want to see new high-quality development within the community, and also stress the importance of utilizing what already exists and building upon those assets.
- Respondents deeply value the City's existing recreation and natural amenities, such as Lake Isaac, and want to ensure these key assets continue to be well-maintained and enhanced in the future.
- Overall, respondents are excited about the City's future and would like to remain engaged and involved during 10 the decision-making process.

# RESPONDENT DEMOGRAPHICS

### TOTAL NUMBER OF SURVEY RESPONDENTS



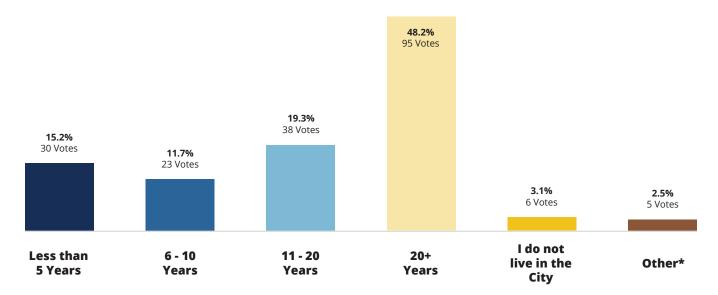
### **GENERAL LOCATIONS OF SURVEY RESPONDENTS**



Total Respondents for this Question: 355

<sup>\*7</sup> respondents reported living outside of Middleburg Heights

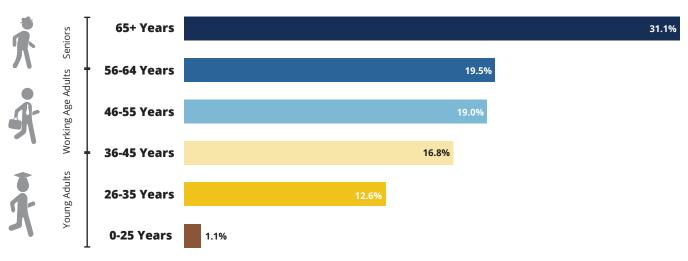
### HOW LONG HAVE RESPONDENTS LIVED IN MIDDLEBURG HEIGHTS?



Total Respondents for this Question: 197

\*Other included comments such as specific residency date ranges and similar types of tenure, including owning a home and renting it out.

### **HOW OLD ARE RESPONDENTS?**

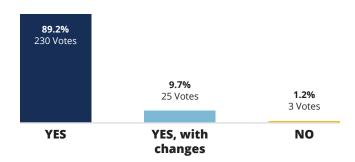


Total Respondents for this Question: 190

# **KEY FINDINGS**

### **CONNECTIVITY & INFRASTRUCTURE**

Do you support this Goal and Strategies? *Total Respondents for this Question: 258* 



#### TOP 5 REASONS RESPONDENTS SUPPORT THIS GOAL

Provides overall connectivity throughout the City

Creates a bicycle-friendly streetscape

Supports citywide walkability

Creates and enhances community gathering spaces

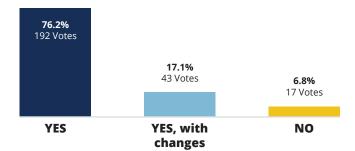
Supports stronger stormwater management

#### TOP 5 **CHANGES** RESPONDENTS WOULD MAKE TO THIS GOAL

Ensure resident's quality of life is not negatively impacted
Integrate Fowles Road into bike/pedestrian improvements
Integrate technology that makes streets safer
Trees and greenspaces should be preserved whenever possible

Make streetscapes/roads look cohesive

# Do you support the Connectivity Framework? *Total Respondents for this Question: 252*



### TOP 5 REASONS RESPONDENTS <u>SUPPORT</u> THIS FRAMEWORK

Provides better direct access and connectivity to destinations

Improves the conditions of existing infrastructure

There is a need for improved pedestrian/bike safety in the City

Will help organize roadways to accommodate multi-modal travel

These changes will help promote healthier lifestyles

#### TOP 5 **CHANGES** RESPONDENTS WOULD MAKE TO THIS FRAMEWORK

Consider impacts on other local roads, such as Fowles Road

Potentially expand the network further into other neighborhoods

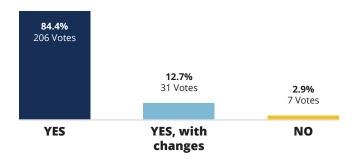
Ensure private property owners are consulted

Safer access to existing amenities, such as Lake Isaac, is key

Consider partnerships with neighboring communities and Metroparks

### **DEVELOPMENT & ZONING**

Do you support this Goal and Strategies? *Total Respondents for this Question: 244* 



#### TOP 5 REASONS RESPONDENTS **SUPPORT** THIS GOAL

Creates walkable destinations for shopping

It makes sense and will support strong development  $% \left( \mathbf{r}\right) =\left( \mathbf{r}\right)$ 

Will improve existing commercial areas
Will encourage new businesses to locate here

.... -------

This will help strengthen our local economy

#### TOP 5 **CHANGES** RESPONDENTS WOULD MAKE TO THIS GOAL

Emphasize and focus efforts at Southland

Enhance what's already in the City and build upon those assets

Ensure any and all development is of a high quality

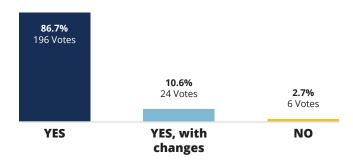
Development should preserve as many trees as possible

Offer new types of businesses that make the City unique

### **KEY FINDINGS**

### **PROGRAMS & FACILITIES**

Do you support this Goal and Strategies? *Total Respondents for this Question: 226* 



#### TOP 5 REASONS RESPONDENTS SUPPORT THIS GOAL

Will create and support new amenities for residents

This will help increase community engagement

Planning for all ages and abilities is critical

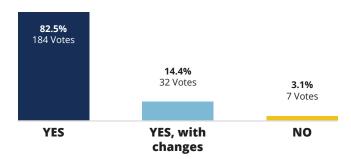
Will continue to grow great community pride in residents

Recreation and programming are crucial services

#### TOP 5 CHANGES RESPONDENTS WOULD MAKE TO THIS GOA

Consider alternative recreation options within the City
Ensure facilities and programs have something for everyone
Ensure existing facilities are also updated and not left behind
Look more closely at Lake Isaac and enhance the park
Consider coordinating efforts with neighboring communities

Do you support the Recreation Facilities Framework? *Total Respondents for this Question: 223* 



### TOP 5 REASONS RESPONDENTS <u>SUPPORT</u> THIS FRAMEWORK

An indoor field house would allow for year-round recreation
This would appeal to all age groups and abilities
Good start and further improvements can always be made
All of the identified areas need enhancements
The more options available to residents, the better

#### TOP 5 **CHANGES** RESPONDENTS WOULD MAKE TO THIS FRAMEWORK

Small amenities by the library for kids would be great

Consider amenities/gathering spots specific for teens/young adults

Enhance lakefront and paved access around Lake Isaac

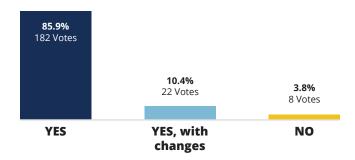
Consider setting aside some land just for wilderness/tree preservation

Make sure amenities have bike and pedestrian access

### **NEIGHBORHOOD CHARACTER & IDENTITY**

### Do you support this Goal and Strategies?

Total Respondents for this Question: 212



#### TOP 5 REASONS RESPONDENTS **SUPPORT** THIS GOAL

More/new signage would be a welcomed improvement

Keeps it a place where everyone feels welcome

This is an excellent idea for the City

Would really create a great place to live, work, and play

Focuses on multi-generational components

#### TOP 5 **CHANGES** RESPONDENTS WOULD MAKE TO THIS GOAL

Ensure the community isn't divided, either physically and emotionally

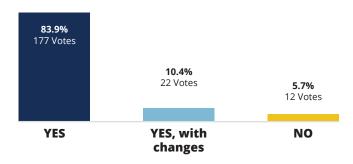
Strengthen property enforcement efforts

 $\label{eq:maintain} \mbox{ Maintain the integrity of the City while attracting new residents}$ 

Enforce City ordinances and regulations for new development

Consider senior-only facilities/locations (55+ age groups)

# Do you support consistent branding and wayfinding? *Total Respondents for this Question: 211*



#### TOP 5 REASONS RESPONDENTS **SUPPORT** THIS CONCEPT

The concepts are clean and simple

Will be extremely helpful to visitors

Perfect for all users, from pedestrians to vehicles

Helps create an "image" for the City

Solidifies a "brand" for the community

#### TOP 5 **CHANGES** RESPONDENTS WOULD MAKE TO THIS CONCEPT

Integrate signage into landscaping

Consider technology with signage (apps, QR codes, etc.)

Make sure signs are easy to read and understand

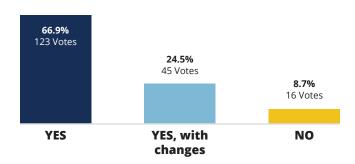
Signage and wayfinding at Southland needs the most attention

Make sure the City stands out/is unique

# **KEY FINDINGS | FOCUS AREAS**

### I-71 & BAGLEY ROAD

Do you support the proposed improvements? *Total Respondents for this Question: 184* 



# TOP 5 REASONS RESPONDENTS <u>SUPPORT</u> THESE RECOMMENDED IMPROVEMENTS

Anything that helps improve traffic is key

A secondary street network is a great idea to divert some traffic

Adds more green spaces and landscaping

Gateway signage would help enhance the City's image

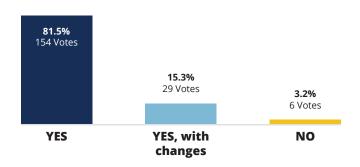
Immense opportunity for redevelopment/expansion

# TOP 5 <u>CHANGES</u> RESPONDENTS WOULD MAKE TO THESE RECOMMENDED IMPROVEMENTS

Ensure the motels and vacant properties are considered in plans
Consider stormwater runoff into surrounding neighborhoods
Integrating bikes and more pedestrian traffic could be too difficult
Ensure traffic does not get diverted to existing residential streets
Make sure ample trees and landscaping are integrated in the area

#### **CENTRAL PARK & MUNICIPAL CAMPUS**

Do you support the proposed improvements? *Total Respondents for this Question: 189* 



# TOP 5 REASONS RESPONDENTS <u>SUPPORT</u> THESE RECOMMENDED IMPROVEMENTS

Creates new outdoor gathering spaces for the community  $% \left( x_{0}\right) =\left( x_{0}\right) +\left( x_{0}\right) =\left( x_{0}\right) +\left( x_{0$ 

Would be an excellent recreation hub for the City

A great welcoming feature into the City

An outdoor amphitheater would be a great addition

This area would be heavily used by residents

# TOP 5 **CHANGES** RESPONDENTS WOULD MAKE TO THESE RECOMMENDED IMPROVEMENTS

Relocate the amphitheater further away from wetlands

Consider a new name for "Central Park" that is unique to the City

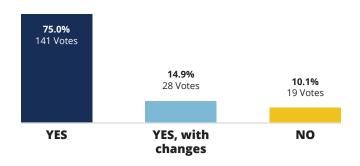
Better parking/access to amphitheater and other features

Ensure stormwater is handled and does not disturb existing wetlands

Better pedestrian access to the library from site improvements

### PEARL ROAD & BAGLEY ROAD

Do you support the proposed improvements? *Total Respondents for this Question: 188* 



# TOP 5 REASONS RESPONDENTS <u>SUPPORT</u> THESE RECOMMENDED IMPROVEMENTS

Showcases the most prominent intersection in the City

The addition of greenery and art will enhance this area

Pedestrian safety improvements are important

Public gathering spaces will help create a downtown feel

Helps modernize and enhance the area

# TOP 5 <u>CHANGES</u> RESPONDENTS WOULD MAKE TO THESE RECOMMENDED IMPROVEMENTS

Ensure existing buildings/vacancies are filled

Any new buildings should be carefully developed

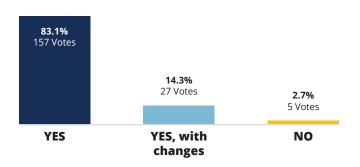
Cohesive building designs/look and feel

Public art should reflect the City's values

Overall, keep the design/layout simple

#### **GREATER SOUTHLAND AREA**

Do you support the proposed improvements? *Total Respondents for this Question: 189* 



# TOP 5 REASONS RESPONDENTS <u>SUPPORT</u> THESE RECOMMENDED IMPROVEMENTS

Would create a live, work, play atmosphere of mixed-uses

Will anchor this side of the community with a key destination

Would drastically improve the area and fill vacancies

New trails and roads will improve connectivity and safety

A great idea to begin rebuilding Southland

# TOP 5 **CHANGES** RESPONDENTS WOULD MAKE TO THESE RECOMMENDED IMPROVEMENTS

Need to ensure appropriate zoning is in place and enforced

Include a new road network to divert some traffic off W. 130th Street

Emphasize improvements to Smith Road

Improve the traffic flow from existing/surrounding businesses

Attract new businesses that will anchor this destination



FOR OUR COMMUNITY FOR OUR REGION FOR OUR FUTURE